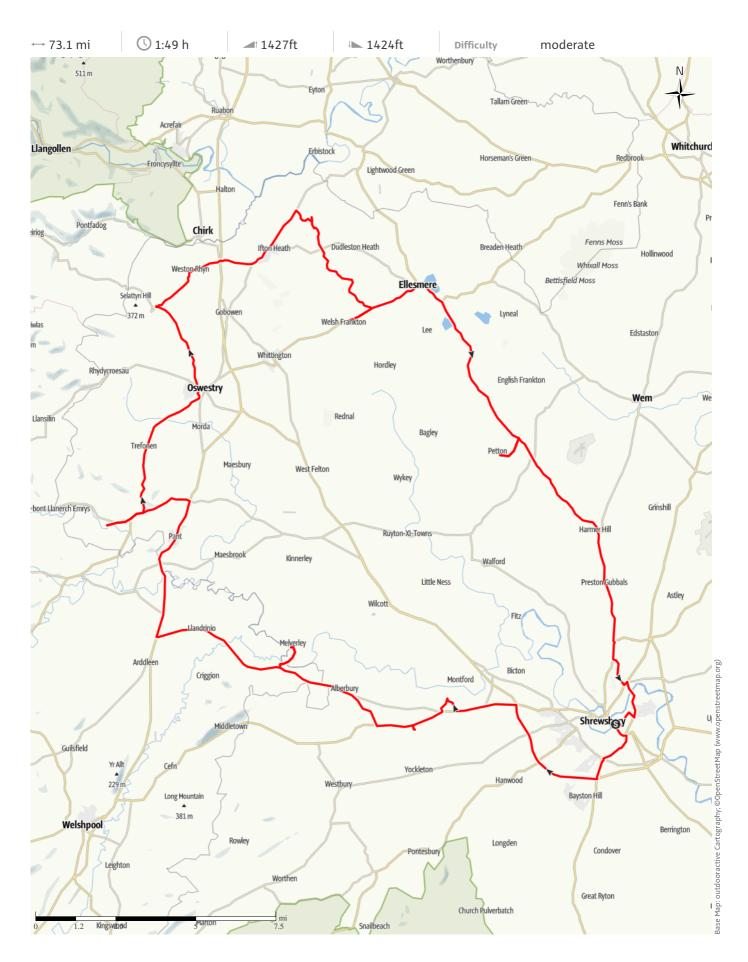
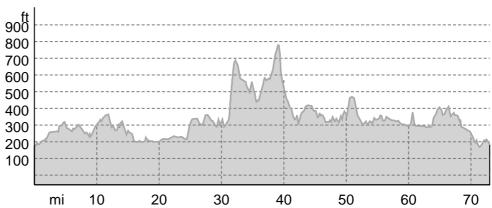
NORTH SHROPSHIRE SCENIC DRIVE

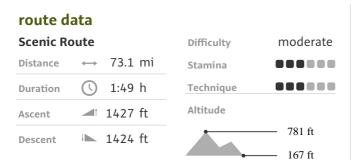



outdooractive

NORTH SHROPSHIRE SCENIC DRIVE

Elevation profile







Best time of year



More route data



Discover Churches

Update: October 05, 2021

This Scenic driving trail takes in some of the most beautiful scenery and churches in north Shropshire on the Welsh border

For more information on what to see and other attractions to visit go to www.visitoswestry.co.uk

This pretty driving trail takes in a number of Shropshire Churches Tourism Group churches. Starting and finishing at Shrewsbury Abbey

this route gives you the opportunity to explore this historic borderland where Shropshire meets Wales.

For more details on other attractions to visit and places

to eat and stay along the trail go to Visit Oswestry

1.

Ford, St Michael's Church

- SY5 9LZ

2.

Cardeston, St Michael's Church -SY5 9NJ

3.

Alberbury, St Michael's and All Angels

- SY5 9AH

NORTH SHROPSHIRE SCENIC DRIVE

outdooractive

4.

Melverley, St Peter

- SY10 8PJ



Scan QR code, save this route offline, share with friends and more...

Website

https://out.ac/ISboiM

5.

Llanyblodwel, St Michael the Archangel

- SY10 8NQ

6.

Oswestry, St Oswald, King and Martyr

- SY11 2SY

7.

Selattyn, St Mary's Church

- SY10 7DH

8.

Dudleston, St Mary

- SY12 9EF

9.

Welsh Frankton, St Andrew

- SY11 4NX

10.

Petton, St Raphael and St Isidore

- SY4 5TQ

Protected areas 🥒

UNESCO World Heritage Pontcysyllte Aqueduct and Canal

Some or all of the following may apply in protected areas:

Observe local conservation rules and information

Takeaway route for iPhone and Android



NORTH SHROPSHIRE SCENIC DRIVE

Legend

Topography		Topographic signs	
φ .	Wood, forest	^1	Summit cross
	Moor, swamp, marsh	· A	Elevation point
	Heath	3{3	Rock
100		☆	Cave
	Residential area with single building Industrial area with single building Cemetery	<u>L</u>	Church
		∔	Chapel
		+ [†] +	Cemetery
	Golf course	H ^H H	Palace/Castle
		-ii	Abbey
	Sportsfield, stadium	•	Monument
	Stadium	ា	Ruin
-	Open-air pool	*	Mine
	Vineyard	∅ *	Cairn
Back Bit	Petrograph	"I" 🛭	Broadcasting towe
	Country border	†	Windwheel
	State border	⊕ X	Water-/windmill
	District border	※	Viewpoint
900	Contour line		
	Special use area		
	Nature reserve		
Road and track		Lifts and railway	
A7	Motorway	<u> </u>	Ropeway lift
B309	Highway		Gondola lift
L333	Statal road	— ———	Chairlift
0A8	Road	— [—	Ski-, draglift
	Main agricultural road		Aerial ropeways
	Agricultural road		Railway
	Trail		Suburban train
	Via Ferrata		Subway
			Tram
		Ŧ	Railway station