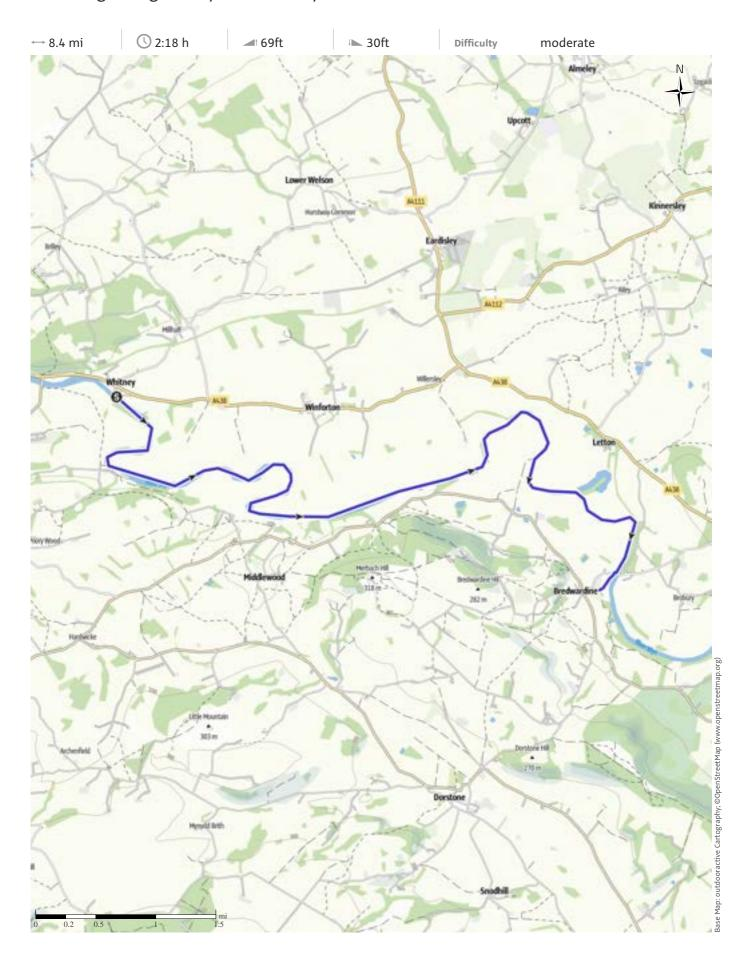
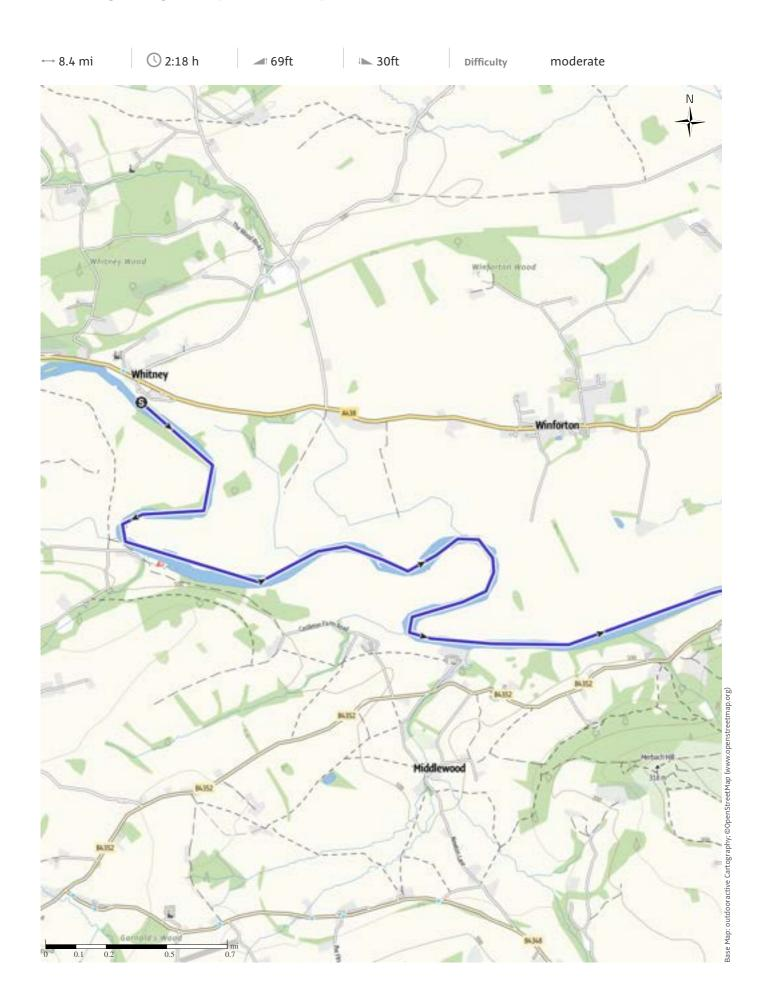
## Canoeing along the Wye 2 - Whitney to Bredwardine



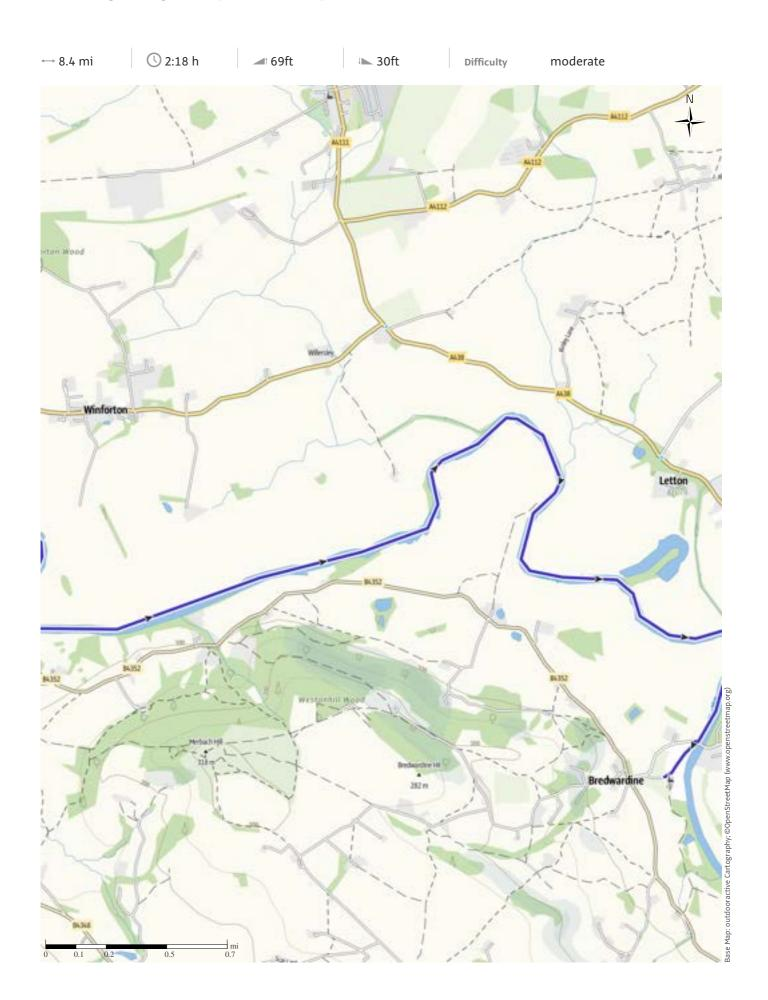


## Canoeing along the Wye 2 Whitney to ...



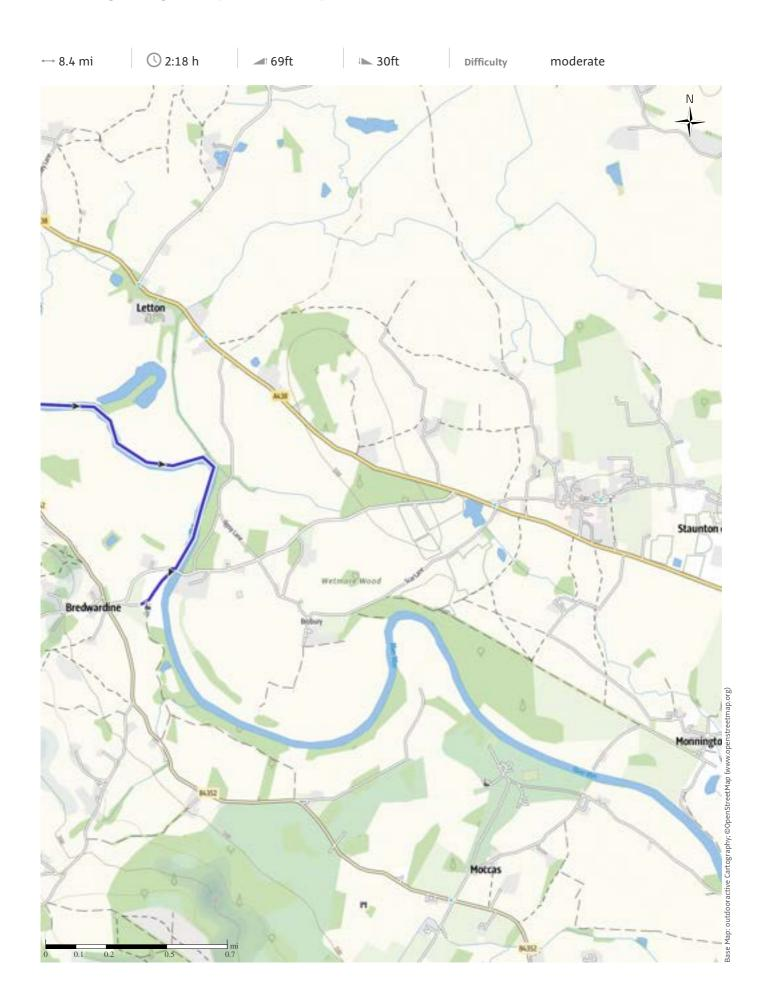


## Canoeing along the Wye 2 Whitney to ...



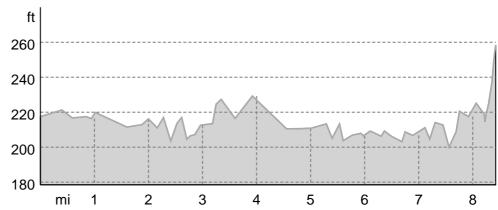


## Canoeing along the Wye 2 Whitney to ...



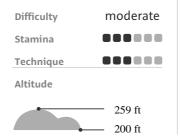
### Canoeing along the Wye 2 Whitney to ...

### **Elevation profile**



# route data Kavaking

$\longleftrightarrow$	8.4	mi
()	2:18	h
<b>1</b>	69	ft
	30	ft
		2:18



### **Best time of year**

JAN	FEB 1	MAR
APR	MAY	JUN
JUL	AUG	SEP
OCT	NOV	DEC

### Ratings

**Authors Experience** 

Community

Landscape

.....

#### More route data



#### **Discover Churches**

Update: October 05, 2021

The River Wye is the fourth-longest river in the UK, stretching some 155 miles from its source on Plynlimon in mid Wales to the Severn estuary. The lower part of this trail is called the Wye Valley and is a designated an Area of Outstanding Natural Beauty. Starting in Hay on Wye, you can either hire a canoe or bring your own. On this relaxing trail, can take as long as you wish stopping overnight at various points, either on camp sites, in a B&B or hotel.

Bredwardine, St Andrew situated above the banks of the Wye in a peaceful setting. In the churchyard is the tomb of Rev Francis Kilvert known for his fascinating Diary, which shed light, humour and pathos on the hard life of the poor in Victorian Times.

#### Takeaway route for iPhone and Android



Scan QR code, save this route offline, share with friends and more...

#### Website

https://out.ac/I4s7mP

part of outdooractive